Taylor plc Wimpey

Former Wisley Airfield

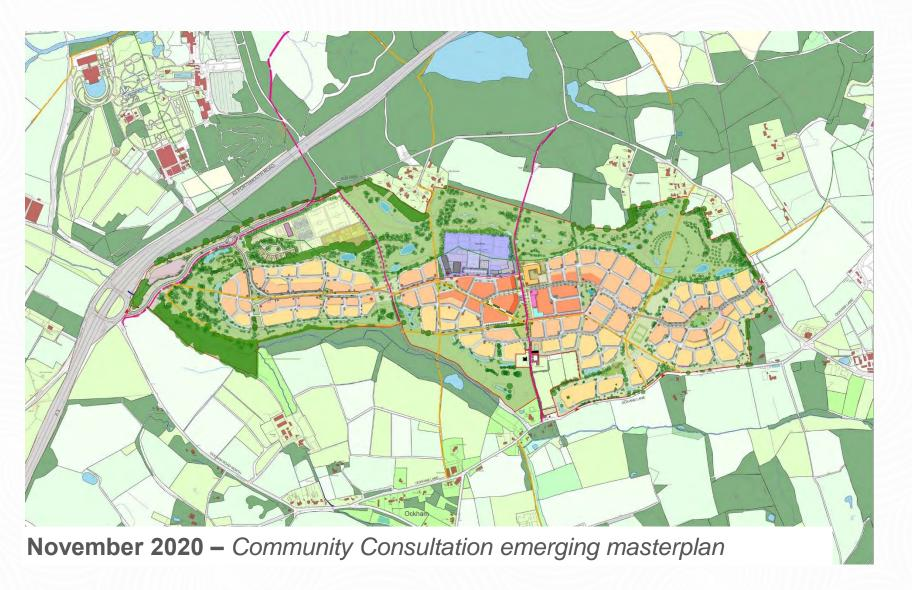
Community Liaison Group Meeting 8

Topic: Design

28th January 2021










Local Character

- Settlement Structure & Form
- Green Spaces
- Massing
- Boundaries and Set Backs
- Architectural Form
- Architectural Detailing





Local Materials Palette

- Predominant material is red orangebrick
- Other bricks include softer red-brown
 brick multistock, and a buff stock
 brick
- Red clay tile hanging is a common decorative feature on gables -both scallop and plain tiles.
- Timber boarding appears
 occasionally often appearing on a
 feature gable or for ancillary buildings.
- Light shades of render or painted brickwork.
- Red clay roof tiles. Some slate roofs





What Makes A Village Green?







Pub & Village Water Pump -**Brockham**



Traditional Signage - Worplesdon



Village Pond - Chiddingfold



Community Space - Brockham



Open Space & Retail - Cranleigh



Cricket Pitch - Shamley Green





Shamley Green



Brockham



























GREEN 2: LOCATION PLAN







Chiddingfold









GREEN 3: LOCATION PLAN









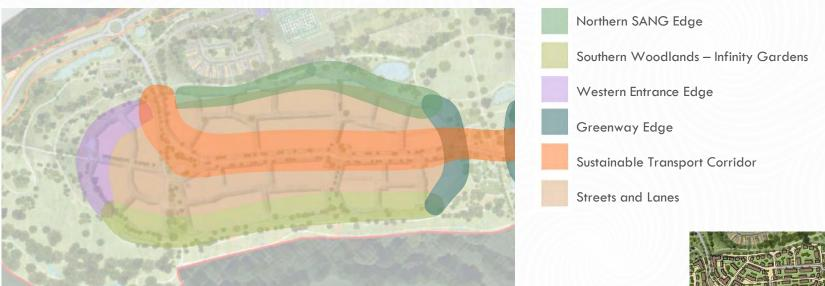
GREEN 4: LOCATION PLAN



Settlement Identity



Character Areas – West Village



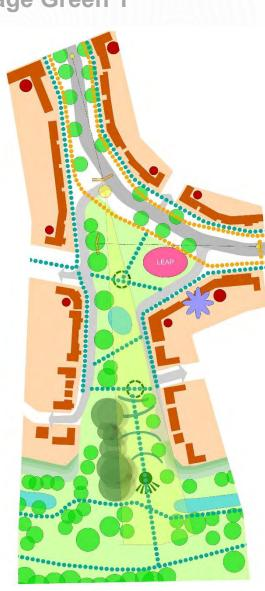


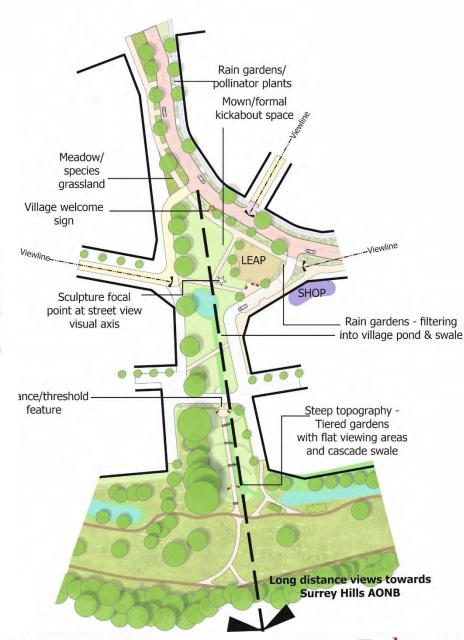




Set Pieces – Village Green 1









The Village Green



Character Areas and Set Pieces



Northern SANG Edge - Low Density



SANG Edge – Low Density Parcel Study



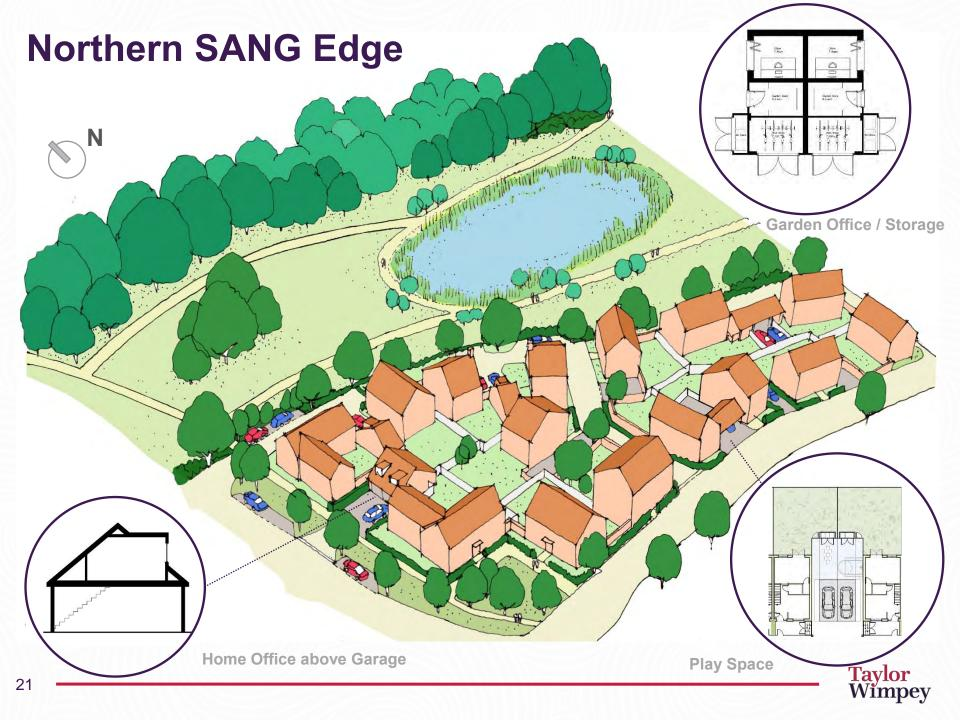




SECTION BB - Green Link to SANG Edge







Masterplan Character Northern SANG Edge



Arborfield Green, Wokingham (GSA)



Freeks Farm, Burgess Hill (PRP)



Ockford Park, Godalming (JTP)



Mindenhurst, Deepcut (GSA)



Masterplan Character
Sustainable Transport Corridor – Medium Density

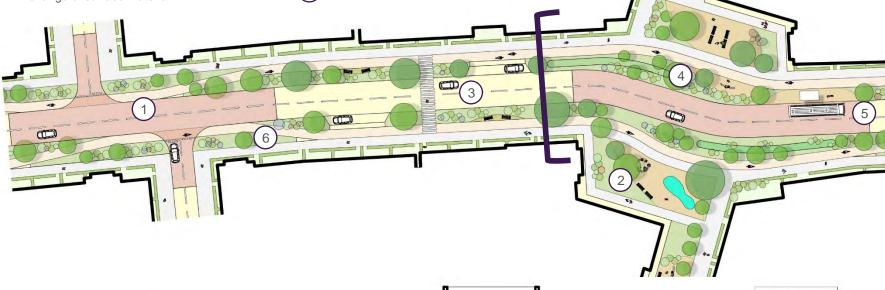




Sustainable Transport Corridor

- Cycleway on both sides of carriageway, with priority at junctions
- Opportunities for pocket parks, places to sit, meet and play
- Regular pedestrian crossing points, with change of surface material

- Surface Water drainage incorporated into generous landscaping.
- Bus stops at convenient locations, regularly spaced along the route
- (6) On street parking in landscaped verge







West Village: Sustainable Transport Corridor

Central Village: Sustainable Transport Corridor



Sustainable Transport Corridor





Masterplan Character Sustainable Transport Corridor



Marleigh, Cambridge (PTEa)



Prince Phillip Barracks, Bordon

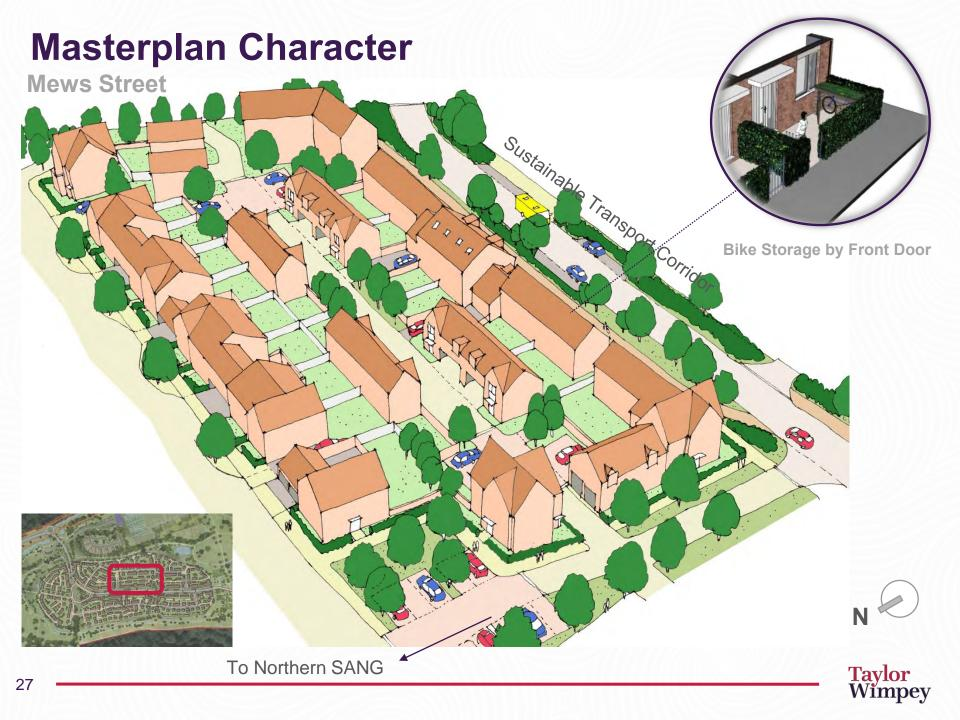


Garlicks Arch (OSP)



Ingress Park, Dartford (GSA)





Streets and Lanes



Streets and Lanes - Medium Density



Marleigh, Cambridge (PTEa)



Ingress Park, Dartford (GSA)

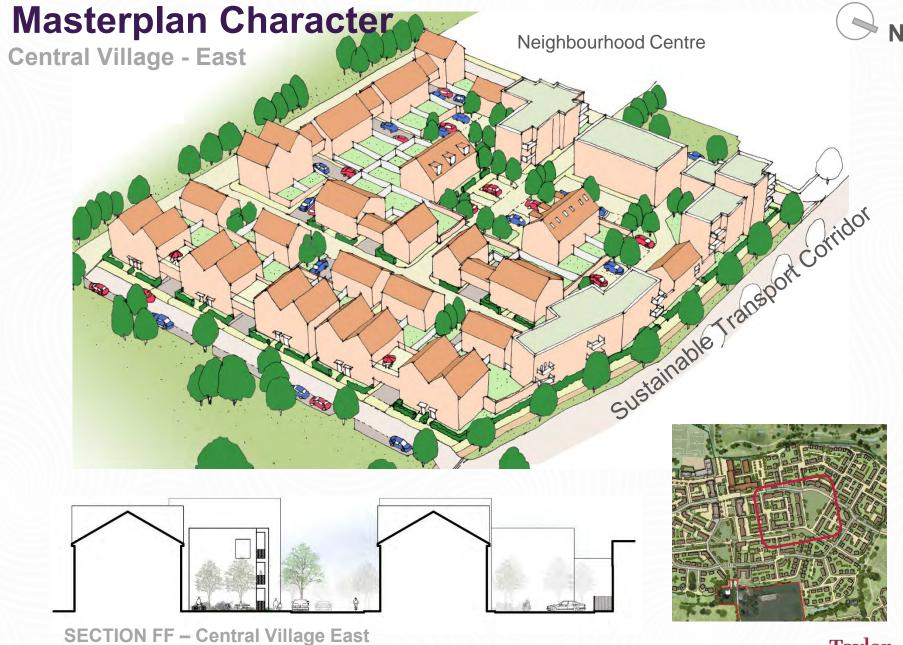


Abode, Cambridge (Proctor and Matthews)



The Avenue, Saffron Walden (PTEa)





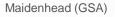
Higher Density





Marleigh, Cambridge (PTEa)







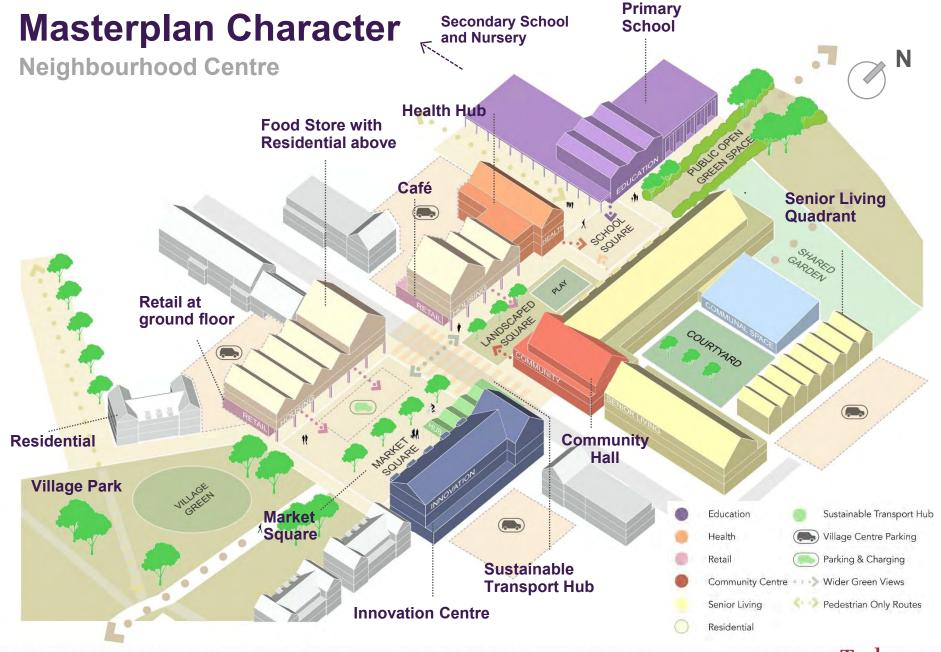
Union Street, Aldershot (JTP)



Higher Density









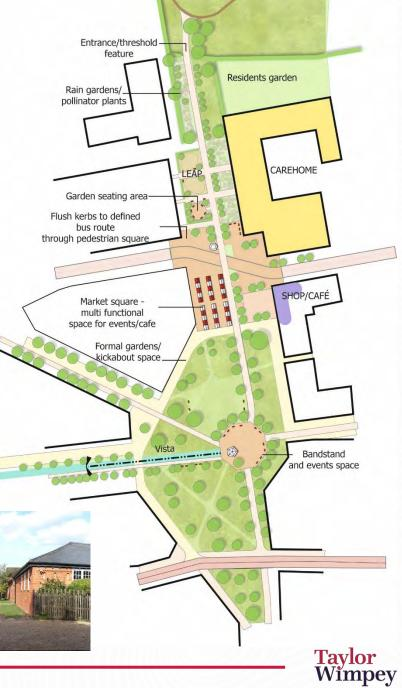
Central Corridor











Masterplan Character Neighbourhood Centre – Character examples











Thank You